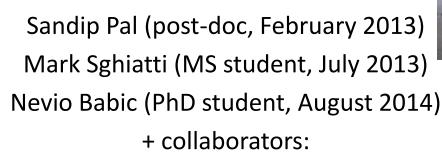
Observations and modeling of the daytime boundary layer around an isolated Mountain

#### **Stephan De Wekker**

University of Virginia



Stefano Serafin (University of Vienna) Jason Knievel/Yubao Liu (NCAR)/Zhaoxia Pu (UU) Dave Emmitt (Simpson Weather Associates) Jim Doyle (Naval Research Laboratory)

MATERHORN meeting , 9 October 2014 University of Utah



### Summary of FY 14 accomplishments

- Spatial variability of winds and PBL height was analyzed using airborne Twin Otter Doppler Wind Lidar (TODWL) measurements from MATERHORN-1.
- Two years of 4DWX output were analyzed to investigate PBL height climatology
- The relative contribution of complex topography and land-surface heterogeneity on the spatial variability in PBL height was investigated using idealized large-eddy-simulations
- Turbulence Kinetic Energy and turbulent fluxes were analyzed from insitu measurements of the Navy Twin Otter during MATERHORN-1
- Two years of 4DWX output were analyzed to identify the most favorable regions for the onset of boundary-layer separation
- The sensitivity of 4DWX to the assimilation of wind profiles from the airborne Doppler wind lidar was investigated
- An unmanned aerial system consisting of a hexa-copter and meteorological sensors was developed for collecting vertical profiles of temperature, humidity, and wind from the surface to 400 ft AGL.

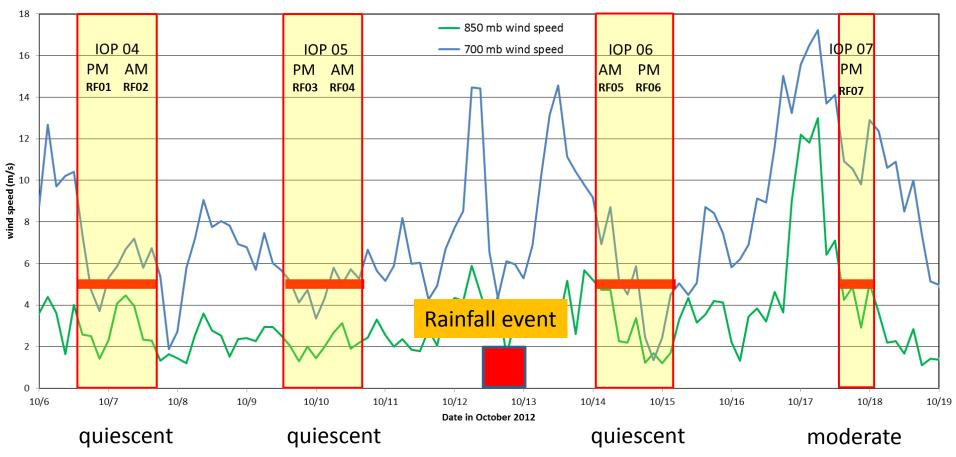
### Twin Otter Doppler Wind Lidar (TODWL) data products

- Downward conical scans and stare
  - U,V,W with 50 m vertical resolution with  $\Delta X$  ~ 1 1.2 km
  - SNR (aerosols)
- Forward stare (for prospecting turbulence structures)
- Additional Twin Otter Measurements, e.g. *in situ* fluxes, meteorological variables, surface temperature, particle counts

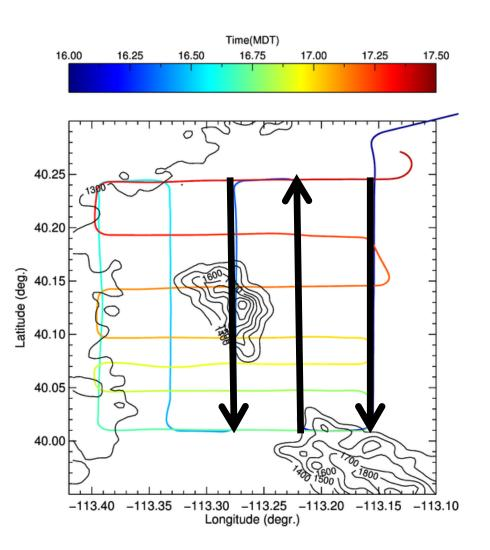


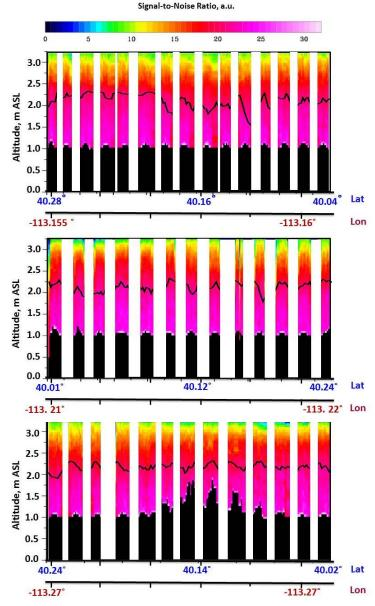
#### MATERHORN-X Fall - airborne

- Twin Otter in Utah between 5 October and 18 October, 2012, participated in 4 IOPs
- Missions lasted ~ 4 hours
- 7 research flights yielded ~3000 wind profiles between surface and 3400 m MSL
- low level flights during each flight
- Co-funded by ONR and ARO



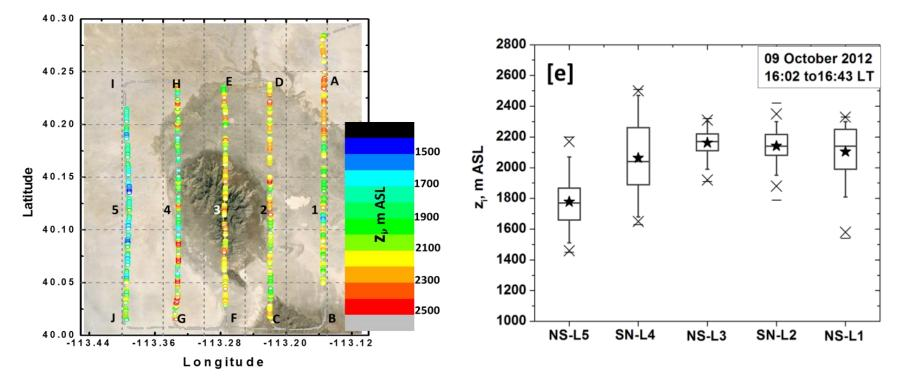
# Spatial variability of PBL height from TODWL





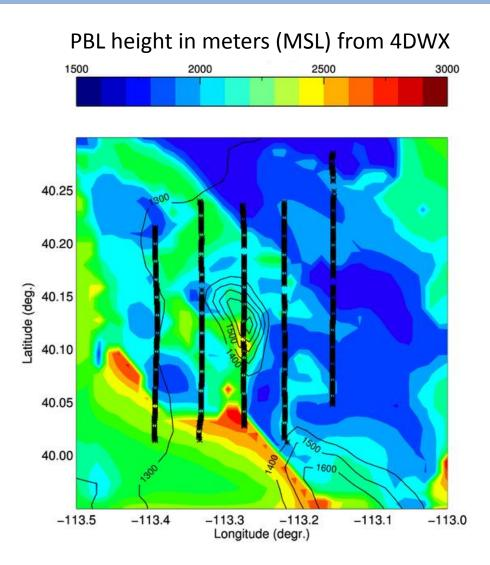
# Spatial PBL height from airborne Doppler lidar

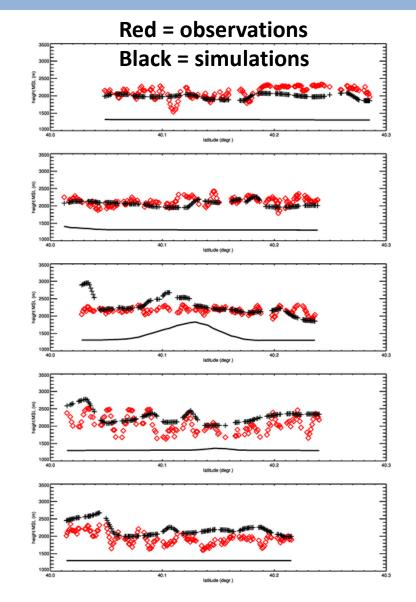
Example: 9 October 2012



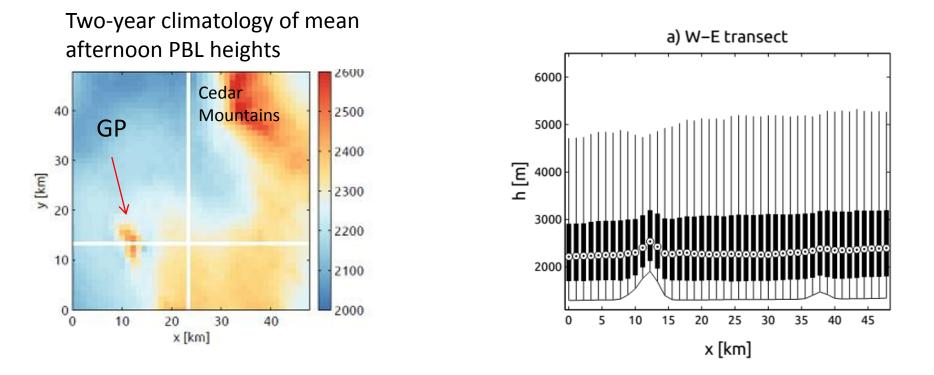
The CBL is thicker on the east (sagebrush plain) than on the west (playa) side.

## Comparison of PBL heights from 4DWX simulations and from TODWL observations





## Spatial CBL height structure from operational NWP runs



Gradual increase of CBL height from west to east (and from north to south)

The CBL is thicker on the east (sagebrush plain) than on the west (playa) side.

-> Observations and simulations show that the boundary layer structure around Granite Peak has a marked spatial heterogeneity.

Two major potential reasons are **differential heat fluxes** and **topography** 

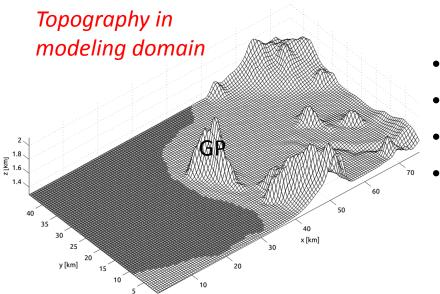
We would like to investigate the relative contribution of differential heat fluxes and topography on PBL height evolution and structure using idealized simulations and the so-called factor separation approach (Stein and Alpert, 1993)

### Model setup

LES with CM1 with 100 m horizontal resolution and 20 m max. vertical resolution

84 x 64 km domain centered on Granite Peak. 9-hour simulations starting at sunrise. Open lateral boundary conditions, lateral and upper Rayleigh damping layers

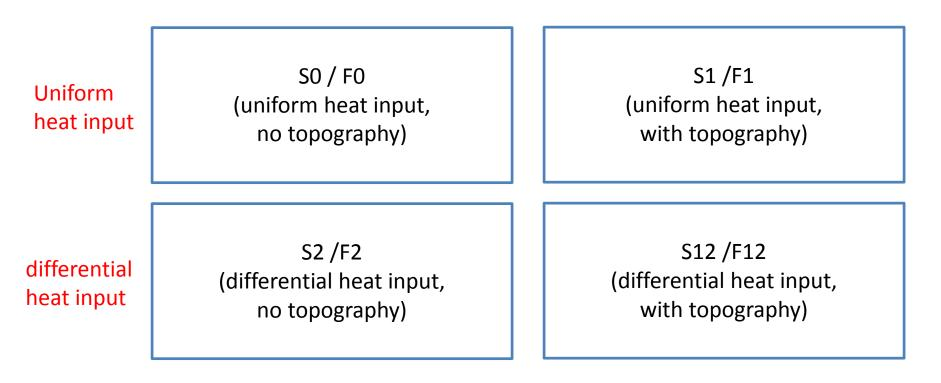
We look at model output after 9 hours of integration (late afternoon).



- SO: no topography, uniform heat input.
- *S1*: with topography, uniform heat input.
- S2: without topography, differential heat input
- *S12*: with topography, differential heat input

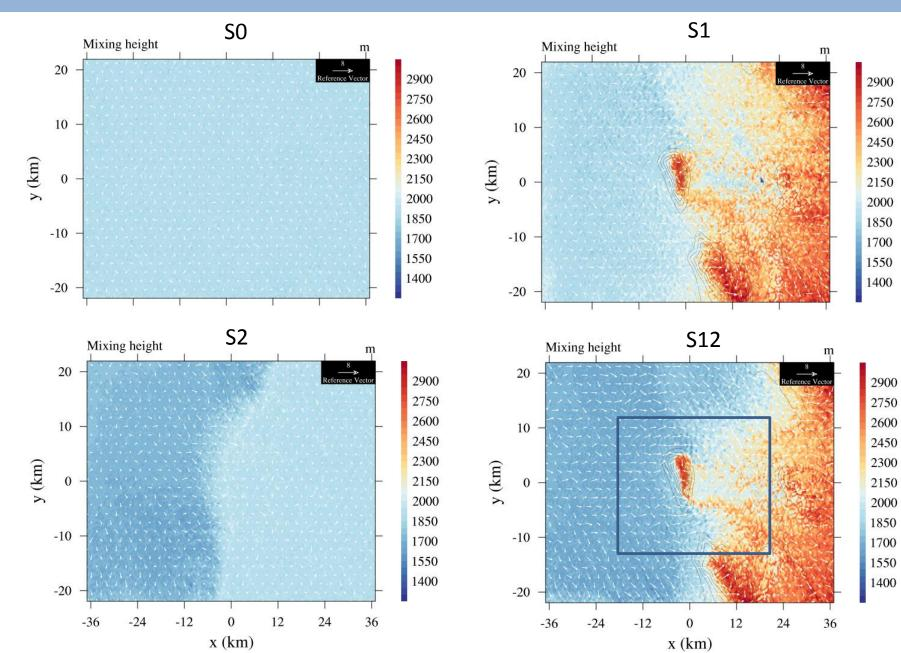
### Results

• The following slides compare 4 runs or factors:

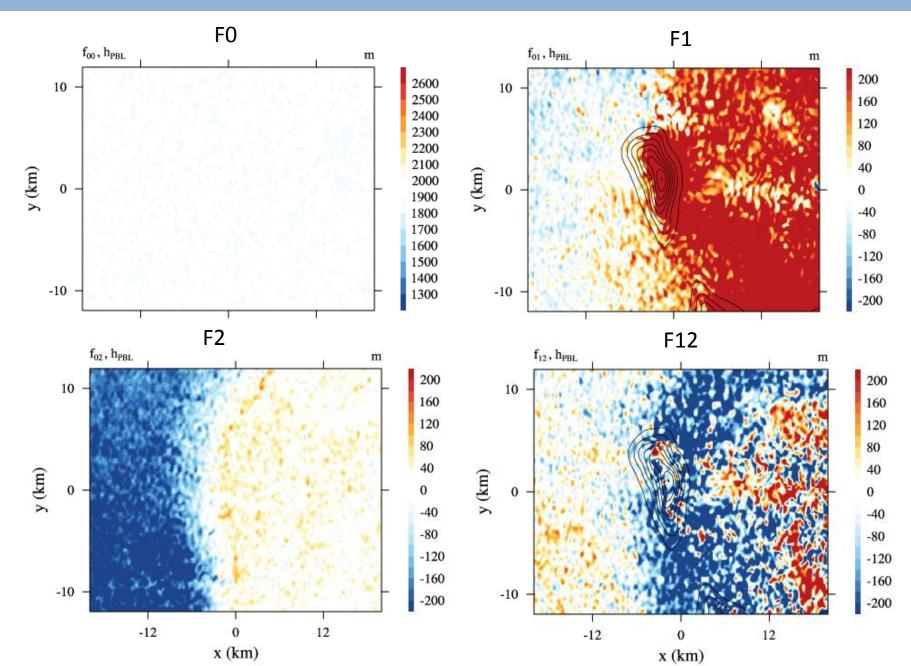


with topography

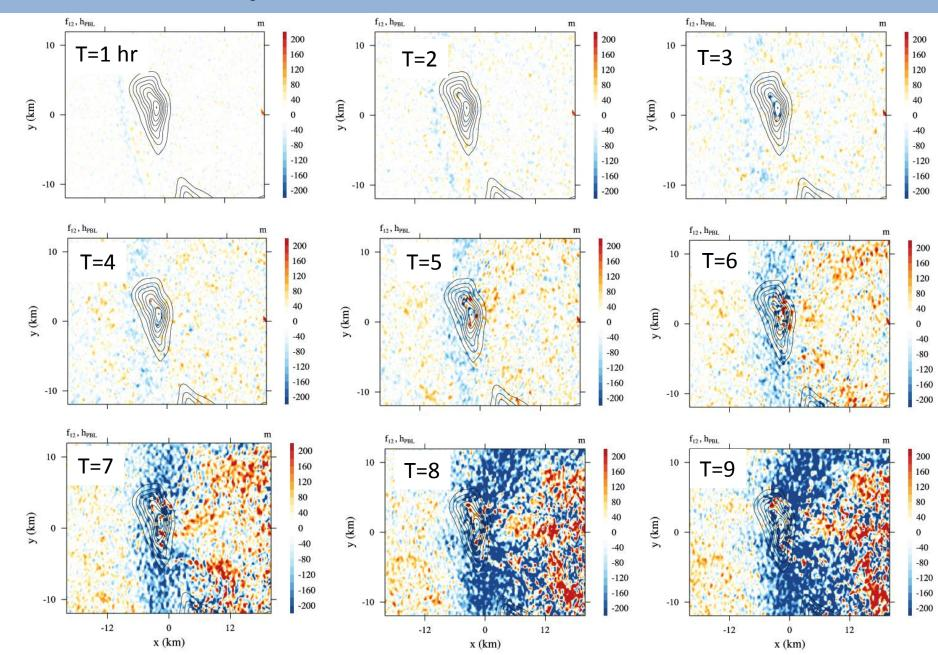
#### Simulations at t=9 hours



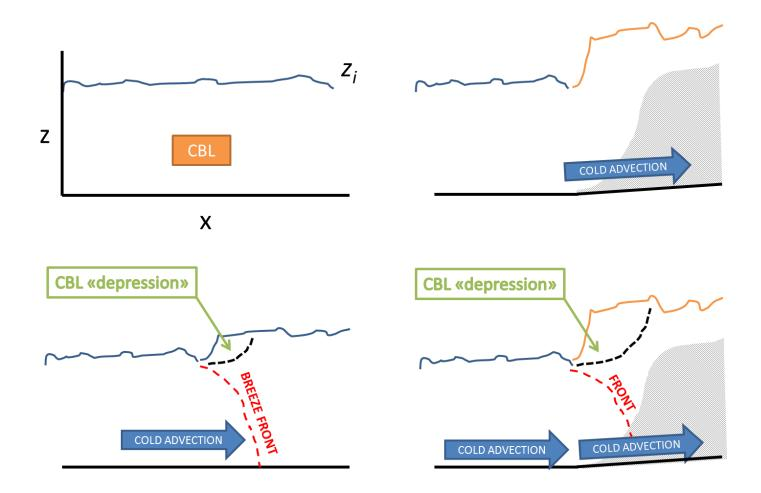
#### Factors at t=9 hours



#### **Temporal evolution of F12**



#### Conceptual model of interaction effect



#### **Outlook summary**

Continued efforts on:

- Spatial variability of winds , PBL height, and PBL turbulence
- PBL height climatology
- idealized large-eddy-simulations
- assimilation of wind profiles from the airborne Doppler wind lidar in WRF/4DWX

New efforts on:

- MATERHORN case study simulations using COAMPS-EDMF
- Surface layer/boundary layer similarity theory



#### Publications/presentations (FY 2014):

#### peer reviewed publications

Vecenaj, Z. and S.F.J. De Wekker, 2014: Determination of nonstationarity in the surface layer during the T-REX experiment. Quarterly Journal of the Royal Meteorological Society, DOI: 10.1002/qj.2458

#### **Conference presentations**

- Babic, N., S.F.J. De Wekker, and Z. Vecenaj Influence of applying stationarity criteria to turbulence data on flux-variance similarity relationships in complex terrain. 16th AMS Conference on Mountain Meteorology, 17-22 August, 2014, San Diego, CA.
- Pal, S., S.F.J. De Wekker, and G. D. Emmitt, , 2014: Spatial Variability of the Atmospheric Boundary Layer Height over an Isolated Mountain: Selected Cases from the MATERHORN-2012 Field Experiment. 16th AMS Conference on Mountain Meteorology, 17-22 August, 2014, San Diego, CA.
- Sghiatti, M., S. Pal, G. D. Emmitt, and S.F.J. De Wekker, 2014: Spatial variability of turbulent kinetic energy and the turbulent fluxes in a daytime boundary layer around an isolated mountain. 16th AMS Conference on Mountain Meteorology, 17-22 August, 2014, San Diego, CA.
- De Wekker, S.F.J., D. Chestnut, G. Lewin, I. Deboisblanc, N. Dodbele, L. Kussmann, R. Mukherji, and S. Phelps, 2014: Investigating local-scale flows in a valley using an instrumented multi-rotor copter. 16th AMS Conference on Mountain Meteorology, 17-22 August, 2014, San Diego, CA.
- De Wekker, S.F.J., and S. Serafin, 2014: Understanding the spatial variability of convective boundary layer depth around an isolated mountain with a factor separation approach. 16th AMS Conference on Mountain Meteorology, 17-22 August, 2014, San Diego, CA.
- Knievel, J.C., Y. Liu, S.F.J. De Wekker, W.Y.Y. Cheng, Y. Liu, and J. C. Pace, 2014: Simulations of meso-gamma-scale circulations near Granite Peak, Utah with NCAR's WRF-based 4DWX system and assimilated airborne lidar data from the MATERHORN 2012 field campaign. 16th AMS Conference on Mountain Meteorology, 17-22 August, 2014, San Diego, CA.
- De Wekker, S.F.J., D. Chestnut, G. Lewin, I. Deboisblanc, N. Dodbele, L. Kussmann, R. Mukherji, and S. Phelps, 2014: Development of an autonomous multi-rotor copter for probing the atmospheric boundary layer. 17th Symposium on Meteorological Observation and Instrumentation. 9-13 June 2014, Westminster, CO.
- Babic, N., Z. Vecenaj, and S.F.J. De Wekker, 2014: Impact of stationarity criteria on surface layer similarity functions in complex terrain, 21st AMS Symposium on Boundary Layers and Turbulence, June 2014, Leeds, UK.
- Serafin, S., and S.F.J. De Wekker, 2014, Understanding the effects of multi-scale flow interactions on convective boundary layer depth. 21st AMS Symposium on Boundary Layers and Turbulence, June 2014, Leeds, UK.
- deBoisblanc, I., N. Dodbele, L. Kussmann, R. Mukherji, D. Chestnut, S. Phelps, G. Lewin, S.F.J. De Wekker, 2014: Designing a Hexacopter for the Collection of Atmospheric Flow Data. IEEE Systems and Information Engineering Design Symposium (SIEDS'14) (Student conference). 25 April 2014. Charlottesville, VA.
- Sghiatti, M.D., S. Pal, G.D. Emmitt, and S.F.J. De Wekker, 2014: Turbulence structure in the daytime boundary layer around an isolated mountain from in-situ airborne measurements. American Meteorological Society Annual Meeting, Atlanta, GA, 3-7 February 2014.
- Knievel, J.C., Y. Liu, S.F.J. De Wekker; J. Pace, W.Y. Cheng, and Y. Liu, 2013: Simulation of meso-gamma-scale morning-transition flows at Granite Peak, Utah with NCAR's WRF-based 4DWX and observations from the MATERHORN 2012 field campaign. American Geophysical Union, San Francisco, 9 13 December 2013.
- De Wekker, S.F.J., Y. Liu, J.C. Knievel, S. Pal, G.D. Emmitt, 2013: Observations and simulations of the wind structure in the boundary layer around an isolated mountain during the MATERHORN field experiment. American Geophysical Union, San Francisco, 9 13 December 2013.
- Serafin, S., S.F.J. De Wekker, and J.C. Knievel, 2013: Boundary-Layer Phenomena in the Vicinity of an Isolated Mountain: A Climatography Based on an Operational High-Resolution Forecast System. American Geophysical Union, San Francisco, 9 13 December 2013.
- Liu, Y., Y. Liu, J.C. Knievel, J. Pace, D. Zajic, S.F.J. De Wekker, LES simulation of synoptic, mechanic-forcing, and thermally-driven flow interaction of Granite Mountain, UT. American Geophysical Union, San Francisco, 9 - 13 December 2013.
- Serafin, S., S.F.J. De Wekker and J. Knievel (2013): Boundary-layer phenomena in the vicinity of an isolated mountain: A climatography based on an operational high-resolution forecast system. 32nd International Conference on Alpine Meteorology, Kranjska Gora (Slovenia), June 3-June 7, 2013.